

Figure 1. Plan view of the drill hole locations at Aamurusko.

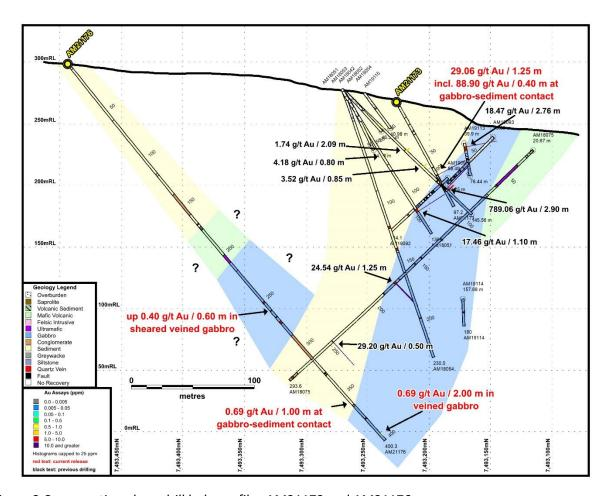


Figure 2 Cross-section along drill hole profiles AM21173 and AM21176

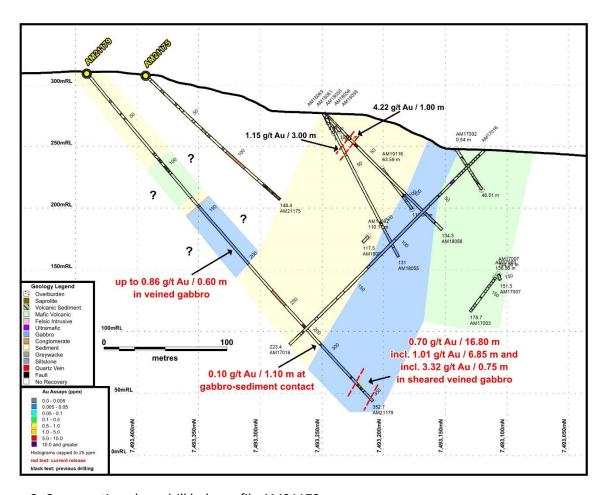


Figure 3. Cross-section along drill hole profile AM21179.

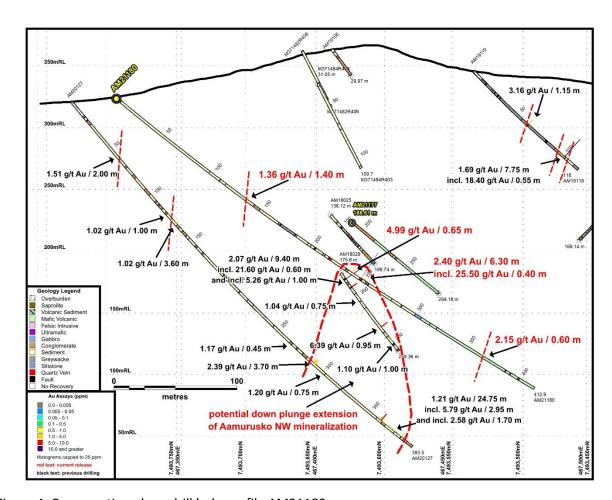


Figure 4. Cross-section along drill hole profile AM21180.



Photo 1. Example of gold mineralization associated with sheared gabbro-sediment contact at Aamurusko Main. AM21173, 29.06 g/t Au over 1.25 m from 68.15 m including 88.90 g/t Au over 0.40 m.



Photo 2. Example of sheared gabbro with elevated gold within north gabbro unit at Aamurusko Main. AM21176, up to 0.4~g/t Au.



Photo 3. Example of gold mineralization within south gabbro unit at Aamurusko Main. AM21179, 0.70 g/t Au over 16.80 m from 331.85 m including 3.32 g/t Au over 0.75 m.



Photo 4. Example of gold mineralization within sandstone at Aamurusko NW. AM21180, 6.30 m @ 2.40 g/t Au from 246.40 including 0.40 m @ 25.5 g/t Au