

Figure 1: Map of the Risti property (Aurion 100%) with drill hole collars, 2024 heavy mineral samples and gold occurrences.

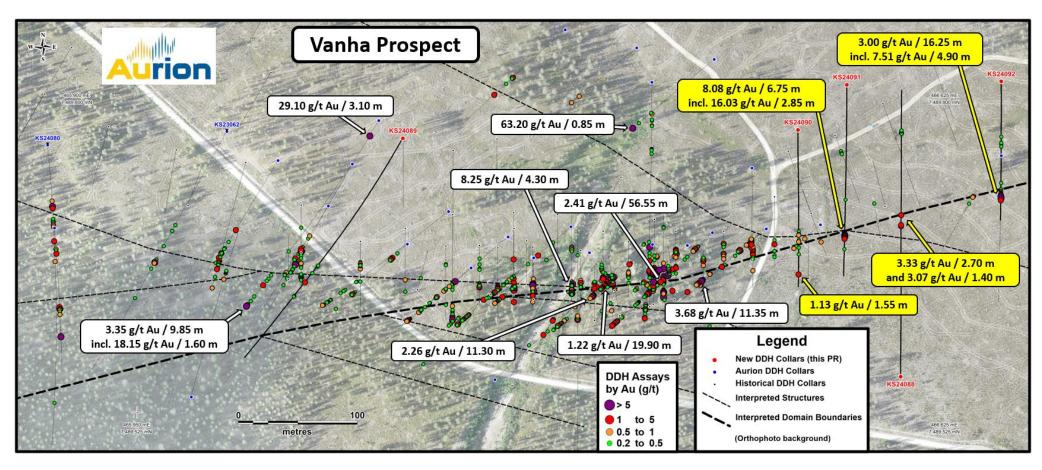


Figure 2: Drill holes at the Vanha prospect, Kaaresselkä area, Risti property.




Figure 3: Schematic long section (looking north) of the Vanha prospect, Kaaresselkä area, Risti property.




Figure 4: Gold mineralization, 8.08 g/t Au over 6.75 m from 186.95 m, in drill hole KS24091.

Vanha prospect, Kaaresselkä area, Risti property